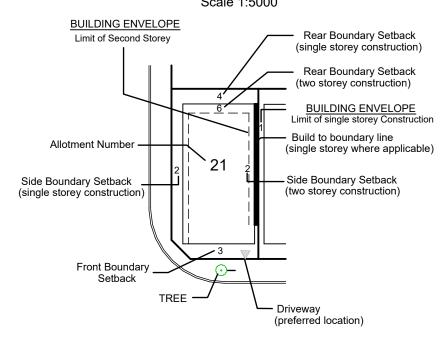


Stage 9 Building Envelope Plan

Key Plan Scale 1:5000



NB: The 'Building Envelope Plan' must be read in conjunction with the written guidelines

REVISION		DATE
6	BOUNDARY BUILD REMOVED FROM 675	21/11/22
5	STREET TREES ADDED	19/05/22
4	AMEND BLDG ENVELOPE FOR LOTS 277.278.281	09/03/22
3	BOUNDARY BUILD ADDED TO 638 - 641 & 675	02/11/21
2	RENUMBER LOT 255 TO 637	06/10/21
1	ADD ELECTRICAL E/M TO T/F	23/09/21

ADELAIDE 2, 124 South Terrace detailed \$4,5000 TG 08 x2450 T 61 8 8201 9600

Original Sheet Size A3

 DRAWING:
 21003B22-R6

 REVISION:
 6

 FILE No:
 21003/10/7

 DATE OF ISSUE:
 21/11/2022

 DRAWN:
 FYF
 CHECKED:

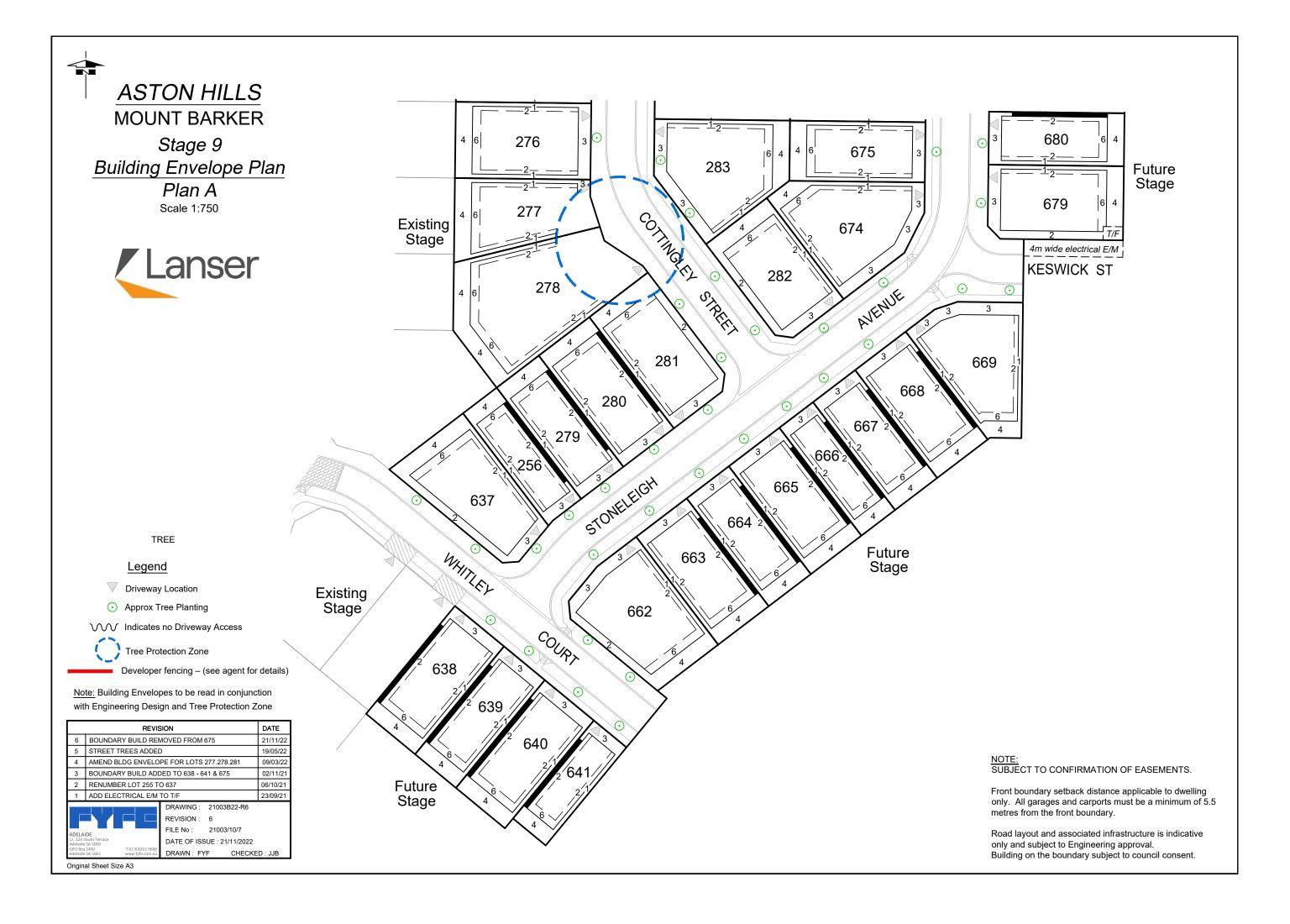
 JJB
 CHECKED:

NOTE: SUBJECT TO CONFIRMATION OF EASEMENTS.

Road layout and associated infrastructure is indicative only and subject to Engineering approval.

Building on the boundary subject to council consent.

SIMS ROAD HAYLE COURT HEYSEN BOULEVARD





ASTON HILLS MOUNT BARKER

Stage 9 Building Envelope Plan Plan B

Scale 1:750



Legend

Driveway Location

Approx Tree Planting

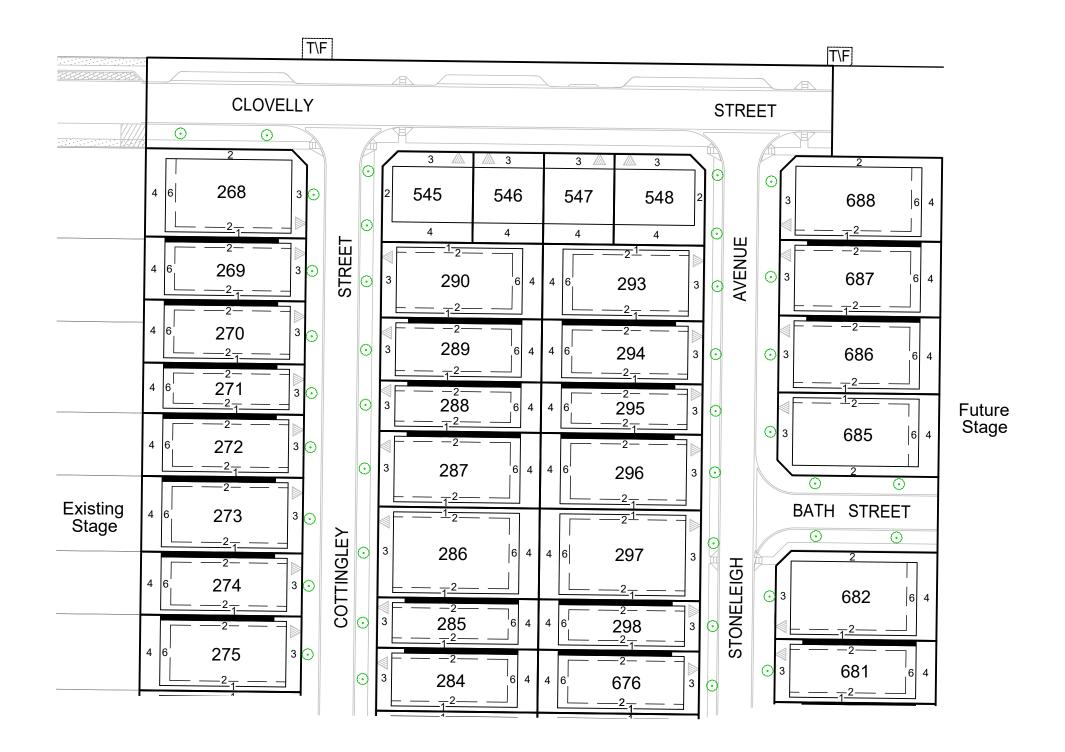
Developer fencing – (see agent for details)

		REVISION	DATE
I	6	BOUNDARY BUILD REMOVED FROM 675	21/11/22
	5	STREET TREES ADDED	19/05/22
	4	AMEND BLDG ENVELOPE FOR LOTS 277.278.281	09/03/22
	3	BOUNDARY BUILD ADDED TO 638 - 641 & 675	02/11/21
	2	RENUMBER LOT 255 TO 637	06/10/21
I	1	ADD ELECTRICAL E/M TO T/F	23/09/21
- 1			



FILE No: 21003/10/7 DATE OF ISSUE : 21/11/2022 CHECKED: JJB

Original Sheet Size A3



NOTE: SUBJECT TO CONFIRMATION OF EASEMENTS.

Front boundary setback distance applicable to dwelling only. All garages and carports must be a minimum of 5.5 metres from the front boundary.

Road layout and associated infrastructure is indicative only and subject to Engineering approval. Building on the boundary subject to council consent.